





Background

The Baltimore City Department of Transportation (BCDOT) is exploring design options for bike infrastructure along Eutaw Place/Street. This project corridor was identified in the City's 2017 Separated Bike Lane Network Plan (SBLNP) and was awarded a state Bikeways grant to complete design from the Maryland Department of Transportation (MDOT) in 2018.

Location

The project corridor is along Eutaw Street/Place from Druid Park Lake Drive, crossing North Avenue and M.L.K. Jr. Boulevard, to Druid Hill Avenue/Centre Street. This will provide a vital link to the City's bike network connecting Druid Hill Park and the "Big Jump" shared use path through several neighborhoods to the Centre Street cycle track and downtown access.



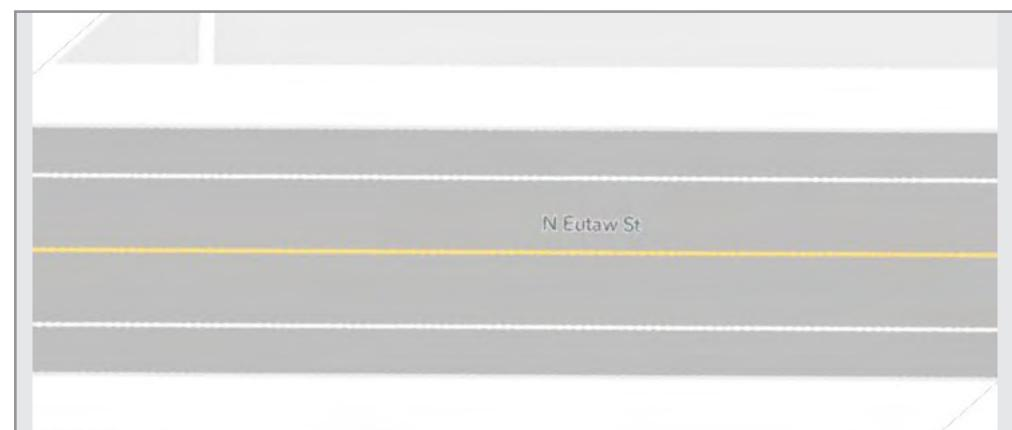


SECTION 1

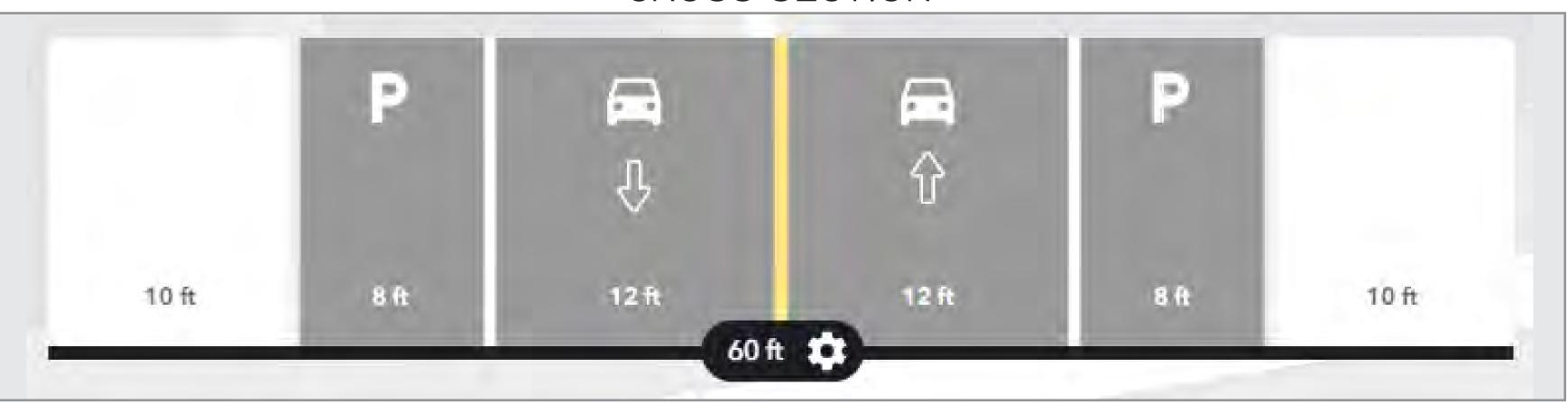
DRUID HILL AVENUE TO MARTIN LUTHER KING JR BOULEVARD

EXISTING CONDITIONS

PLAN VIEW

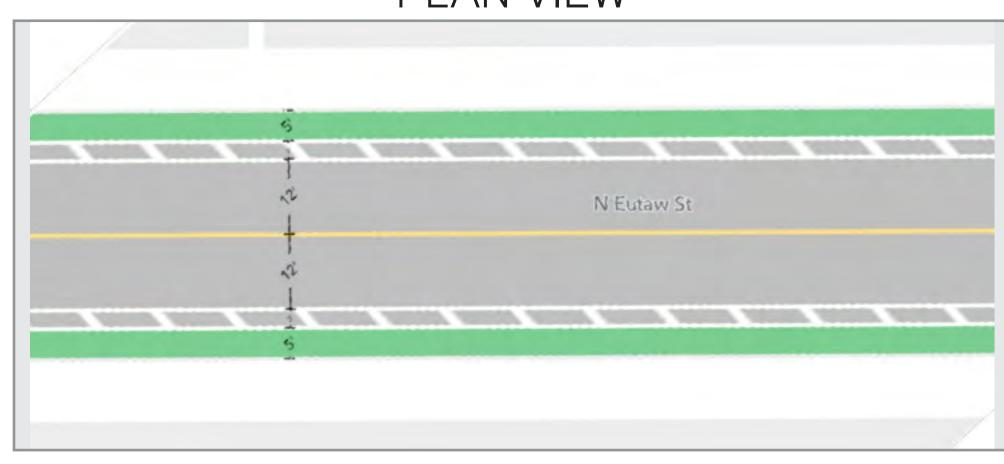


CROSS SECTION



ALTERNATIVE A

PLAN VIEW

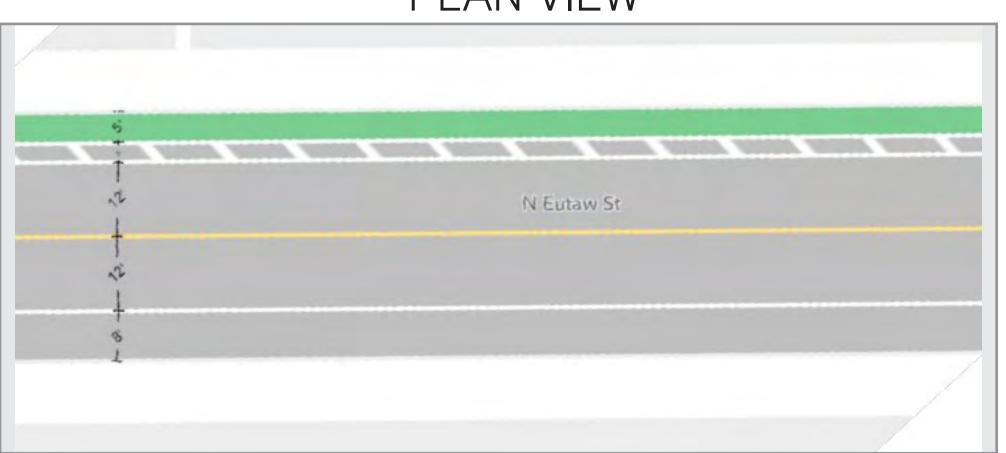


CROSS SECTION



ALTERNATIVE B

PLAN VIEW



CROSS SECTION





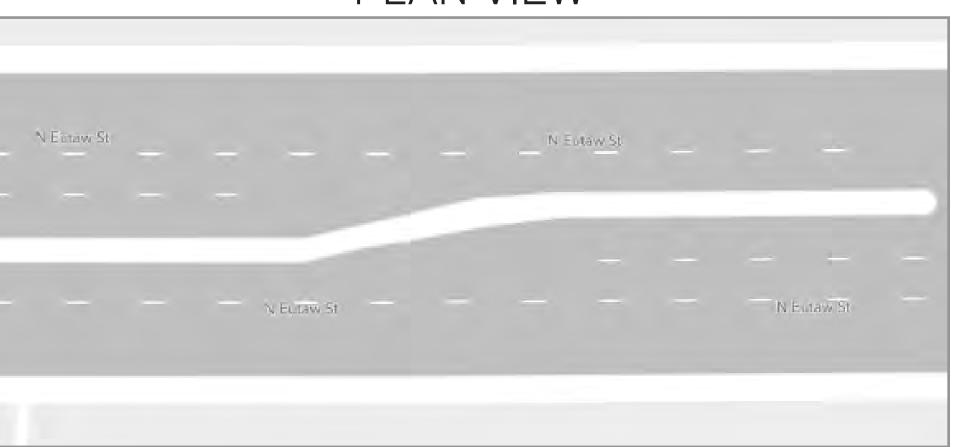


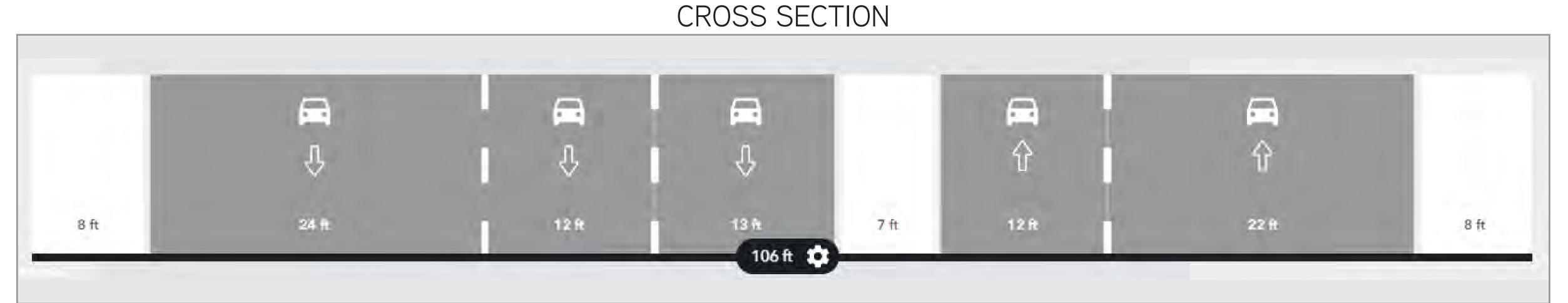
SECTION 1

DRUID HILL AVENUE TO MARTIN LUTHER KING JR BOULEVARD

EXISTING CONDITIONS

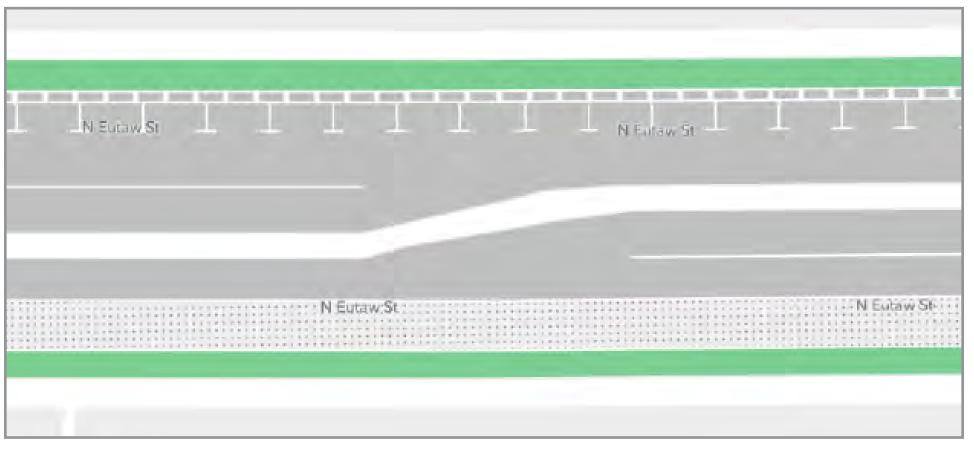







ALTERNATIVE C

PLAN VIEW










SECTION 2

DOLPHIN STREET TO NORTH AVENUE

EXISTING CONDITIONS

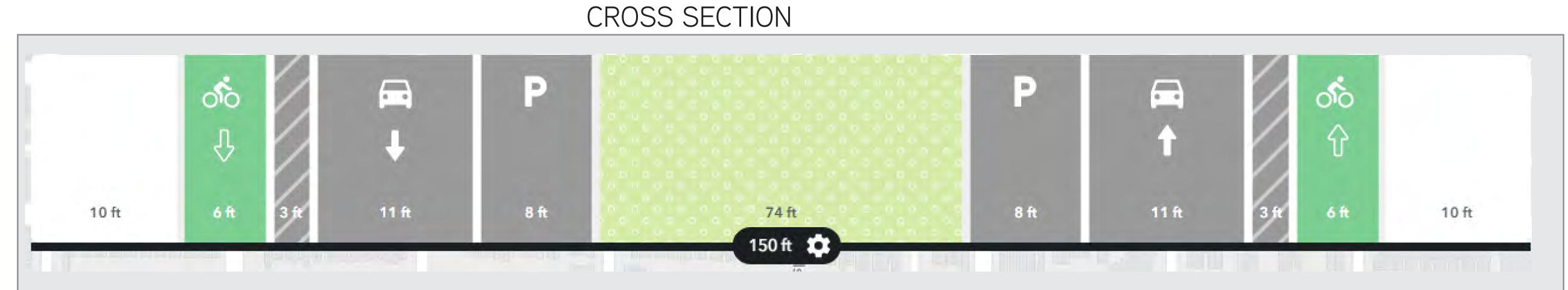
PLAN VIEW



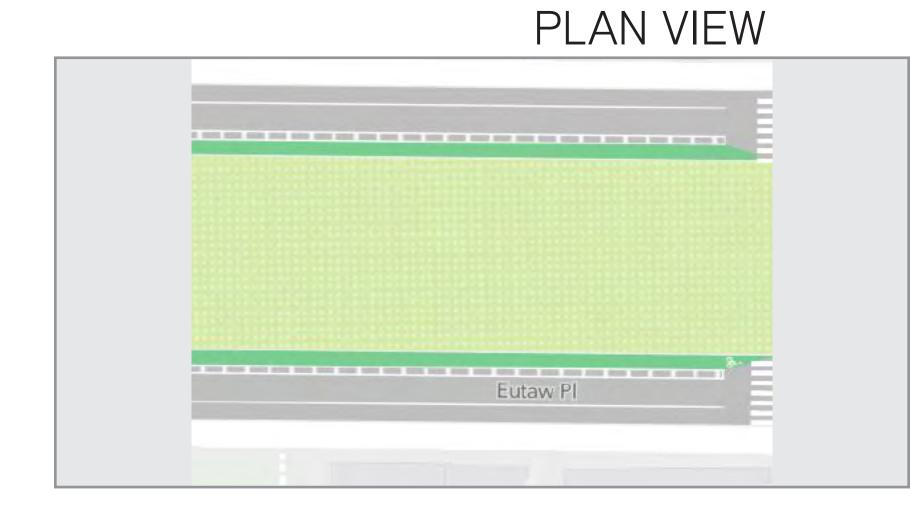
ALTERNATIVE A


PLAN VIEW

Eutaw Pl



ALTERNATIVE B



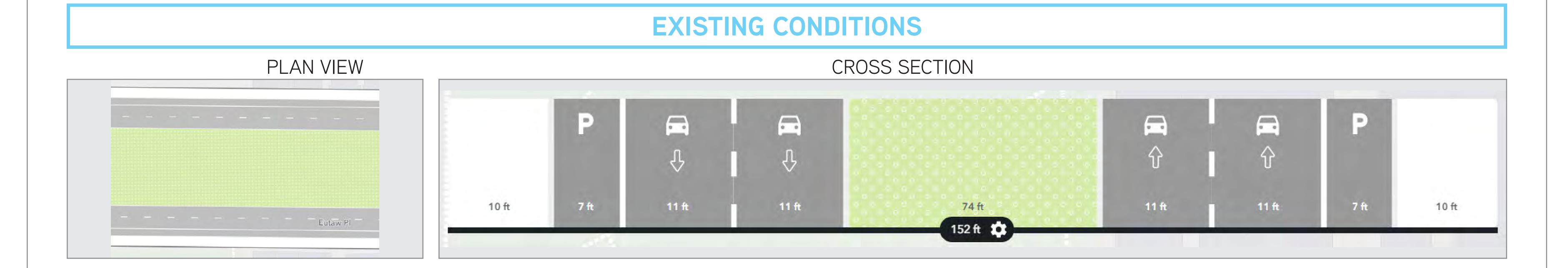


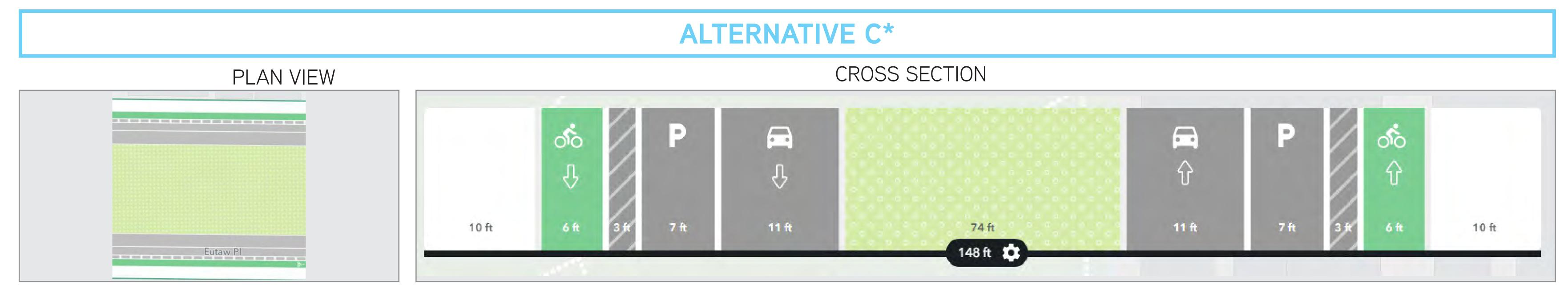




SECTION 2

DOLPHIN STREET TO NORTH AVENUE





* NOT TO BALTIMORE CITY FIRE DEPARTMENT STANDARDS AND WOULD REQUIRE REVIEW AND EXEMPTION

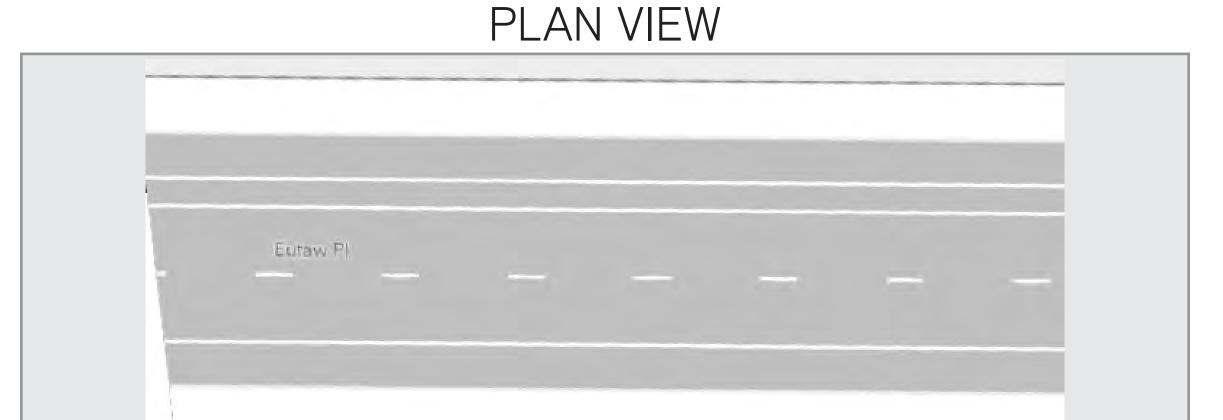


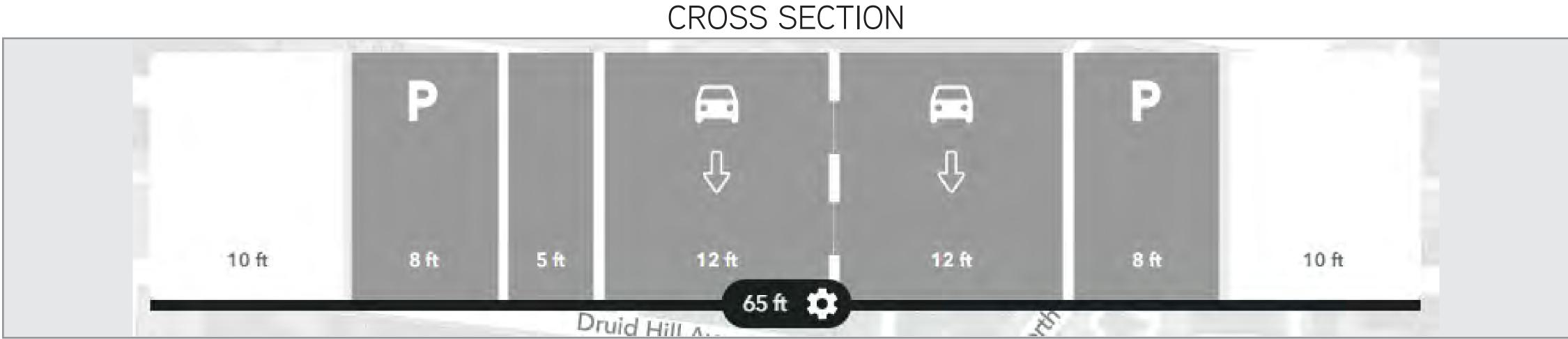


SECTION 3

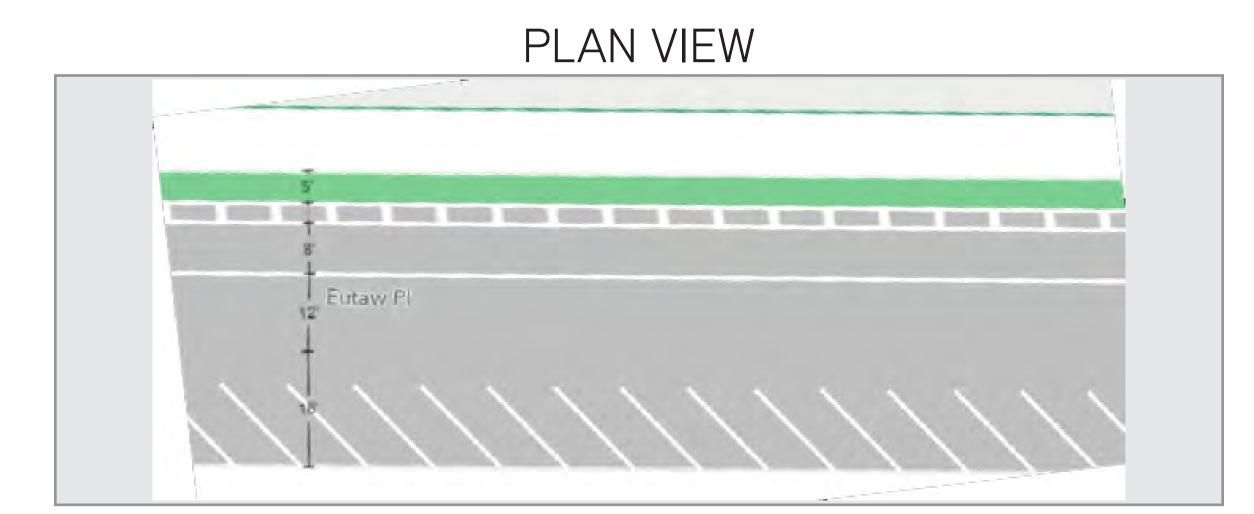
NORTH AVENUE TO DRUID PARK LAKE DRIVE (EUTAW PLACE)

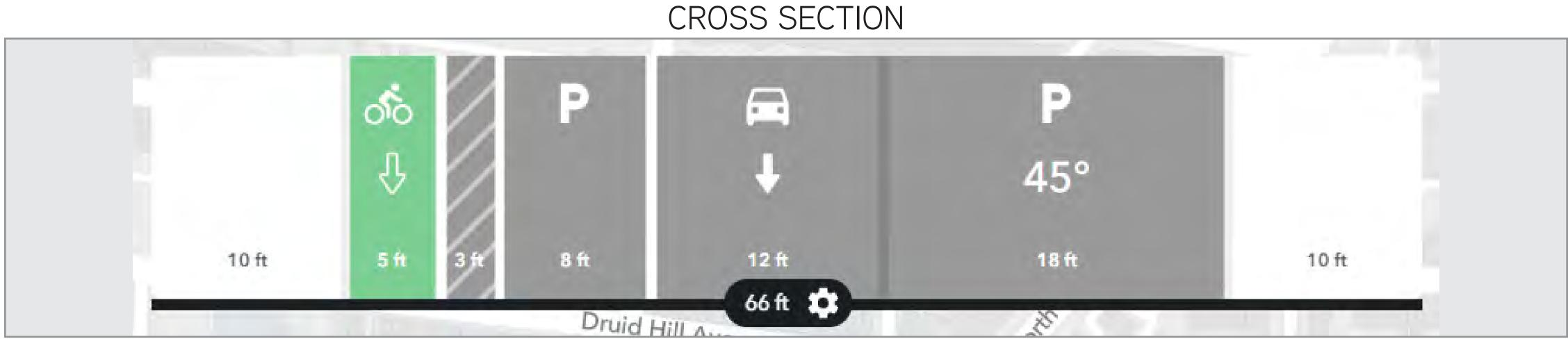
EXISTING CONDITIONS





ALTERNATIVE A









SECTION 3

NORTH AVENUE TO DRUID PARK LAKE DRIVE (MADISON AVENUE)

64 ft 💢

Druid Hill A.

